## <u> ທetAlly</u>

# AirMapper<sup>™</sup> Site Survey

Wi-Fi and Bluetooth site surveys in the palm of your hand – no laptop, no dongle, and no tethered device.

#### **Overview**

Introducing the **AirMapper™ Site Survey** app for both the AirCheck™ G3 Wi-Fi 6 Wireless Analyzer and EtherScope® nXG Portable Network Expert. With AirMapper, users of these portable tools can quickly and easily gather location-based Wi-Fi and Bluetooth measurements and create visual heat maps of key performance metrics in Link-Live or AirMagnet® Survey PRO\*. The AirMapper app is ideal for quick site surveys of new deployments, change validation, and performance verification.

- Complete faster and easier Wi-Fi and Bluetooth site surveys with an entirely mobile platform (that also includes in-depth analysis tools).
- Perform enterprise-grade active or passive surveys without the need of a dongle or tethered device.
- Perform professional SNR and noise measurements with an easy-to-use handheld instrument.
- Examine real-world coverage and gain insight into user experience to avoid performance complaints and costly Wi-Fi network re-design—See what the user is experiencing at that moment!
- Automatically identify common Wi-Fi network problems using the InSites intelligence in Link-Live.
- Collaborate—Easily share and visualize survey data through the Link-Live collaboration, reporting, and analysis platform.

AirMapper Site Survey on AirCheck G3 or EtherScope nXG provides accurate and complete heat maps by measuring Wi-Fi and Bluetooth performance from the perspective of other mobile devices. Users can map RF signal coverage and visualize Wi-Fi and Bluetooth network performance at every location on the floor. The ease and portability of this solution enables technicians to quickly troubleshoot or validate Wi-Fi and Bluetooth networks by measuring the realworld experience of mobile device users.

With Link-Live or AirMagnet Survey PRO creating powerful visualizations of the recorded data, centralized engineers can analyze test results from far-flung remote sites without travel.

\* Bluetooth site survey visualizations are only available in Link-Live.

#### **Key Features**

- Measure Signal Coverage, SNR, AP Coverage, Adjacent and Co-Channel Interference, Tx/Rx Rates and more
  - Validate Wi-Fi and Bluetooth Networks from Mobile Device User Point-of-View

Note: AllyCare support required for some functionality.

- Identify Wi-Fi Access Point and BLE Beacon Configurations and Properties
- Upload and Visualize Survey Results in Link-Live or AirMagnet Survey PRO



Now with Wi-Fi 6/6E!





Device



#### **Simplified Project Management and Collaboration**

The AirMapper Ecosystem supports the creation and calibration of floorplans in Link-Live. Once created, the floorplan(s) can be automatically sent to any of the AirMapper collectors (AirCheck G3 or EtherScope nXG units) in the user's organization.

#### **Comprehensive Wi-Fi Surveys, Passive and Active**

AirMapper supports both passive and active surveys. Different from passive surveys, active surveys allow you to perform a site survey while being actively connected to a Wi-Fi network. Active surveys are commonly used to validate Wi-Fi network performance and roaming. With their dual radios, both AirCheck G3 and EtherScope nXG enable simultaneous passive and active surveys to gather critical site metrics and validate enduser device experience and roaming on a single walk through.

#### **Bluetooth Site Surveys**

Using the AirMapper Site Survey app, users can perform passive Bluetooth and BLE surveys, making it easier to validate coverage when using Bluetooth for "Real Time Location" (RTLS) or identify and locate Bluetooth devices in the area.

Filter		EVT BL	E Survey 2:33:13 PI	M 5/7/21 45	Rows								
Address	RSSI	Name $\downarrow$	Company Name	Company ID	Beacon Type	TX Power	Eddystone Namespace	Eddystone Instance	URL	iBeacon UUID	iBeacon MajorID	iBeacon MinorID	Advertisement flags
dd3316-00020c	-64	EVT-4			Eddystone UID	-18	0x626c75656	0x000000000					General Discoverable Br Edr not Support
dd <mark>331</mark> 6-00020c	-71	EVT-4	Apple, Inc.	76	Beacon	-59				426c7565-43	3838	4949	General Discoverable Br Edr not Support
dd <mark>331</mark> 6-00020c	-64	EVT-4			Unknown								General Discoverable Br Edr not Suppo
dd3316-00020c	-68	EVT-4			Eddystone URL	-18			https://www.bluec				General Discoverable Br Edr not Support
dd3316-000389	-74	EVT-3			Eddystone URL	-18			https://www.bluec				General Discoverable Br Edr not Support
dd3316-000389	-71	EVT-3	Apple, Inc.	76	iBeacon	-59				426c7565+43	3838	4949	General Discoverable Br Edr not Suppo
dd3316-000389	-76	EVT-3			Eddystone UID	-18	0x626c75656	0x000000000.					General Discoverable Br Edr not Suppo

Bluetooth and BLE device information

#### **Automatic Problem Detection**

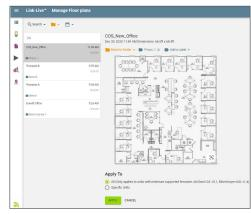
The AirMapper Site Survey app makes it easy for anyone to quickly identify Wi-Fi network problems using the InSites intelligence in Link-Live. InSites simplifies the process of Wi-Fi network troubleshooting by automatically comparing the AirMapper Site Survey data collected on-site to a set of pre-defined thresholds, providing a visual Pass or Fail indication on the heatmap.

#### **Access Point Location**

The AirMapper app simplifies the process of validating new installations or locating rogue devices by automatically triangulating the position of Access Points on a floor plan through the use of Link-Live.

#### **Ensure Complete Record Keeping**

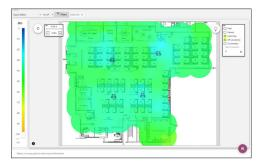
Add Comments on Floor Plan – you can document network issues and changes while performing a site survey. AirMapper allows you to add comments anywhere on the floor plan to record observations or notes, which will be visible on both Link-Live or AirMagnet Survey PRO along with the survey measurements.




Manage floorplans in Link-Live



Bluetooth and BLE metrics that can be used to identify coverage and configuration problems.



Access point location and automatic problem area identification



Add comments on floor plans

## Comprehensive Visualizations Speed Validation and Troubleshooting

Link-Live and AirMagnet Survey PRO feature a complete set of pre-configured visualizations to help you ensure coverage, connectivity, and performance. Adjusting threshold values indicates areas where measured metrics fail to meet network requirements. The "auto-scale" feature in Link-Live provides more granularity and instant visibility in variations of key Wi-Fi metrics.

#### **Pre-configured heatmaps:**

- Signal (dBm)
- Noise (dBm), SNR (dB)
- Co-Channel Interference
- Adjacent Channel Interference
- AP Coverage
- Min Basic Rate (Mbps)
- Beacon Overhead
- Max Tx, Max Rx Rates (Mbps)
- Max, Min MCS

#### **Simplified Wi-Fi Design Validation**

AirMapper allows you to quickly and easily validate Wi-Fi designs created with AirMagnet Survey PRO. Import your AirMapper project into AirMagnet Survey PRO and use the available tool set to compare your design to the data collected with AirMapper.



Powerful visualizations for critical Wi-Fi and Bluetooth metrics



Automatic problem detection with the InSites intelligence



## **Premium Customer Services**

Enhanced site survey visualizations and filtering are available to customers with AllyCare support on their AirCheck G3 or EtherScope nXG. AllyCare is a comprehensive support and maintenance service for NetAlly's Network Tools and AirMagnet<sup>®</sup> software that offers significant value over standard warranty. Membership of AllyCare can be purchased as either a 1-year membership or the value-added 3-year membership rate.

#### For more information visit: support.netally.com

#### netally.com/products/airmapper-site-survey

